

# India Meteorological Department (Ministry of Earth Sciences)

#### **BULLETIN NO. 20 (BOB/07/2022)**

TIME OF ISSUE: 0815HOURS IST DATED: 25.10.2022

FROM: INDIA METEOROLOGICAL DEPARTMENT (FAX NO. 24643965/24699216/24623220)

TO: CONTROL ROOM, NDM, MINISTRY OF HOME AFFAIRS (FAX.NO. 23093750)

**CONTROL ROOM NDMA (FAX.NO. 26701729)** 

**CABINET SECRETARIAT (FAX.NO.23012284, 23018638)** 

PS TO HON'BLE MINISTER FOR S & T AND EARTH SCIENCES (FAX NO.23316745)

SECRETARY, MOES (FAX NO. 24629777)

H.Q. (INTEGRATED DEFENCE STAFF AND CDS) (FAX NO. 23005137/23005147)

**DIRECTOR GENERAL, DOORDARSHAN (23385843)** 

**DIRECTOR GENERAL, AIR (23421105, 23421219)** 

**PIB MOES (FAX NO. 23389042)** 

**UNI (FAX NO. 23355841)** 

D.G. NATIONAL DISASTER RESPONSE FORCE (NDRF) (FAX NO. 26105912, 2436 3260)

**DIRECTOR, PUNCTUALITY, INDIAN RAILWAYS (FAX NO. 23388503)** 

CHIEF SECRETARY, GOVT. WEST BENGAL (FAX NO. 033-22144328)

CHIEF SECRETARY, GOVT. OF ASSAM (FAX NO. 0361-2237200)

CHIEF SECRETARY, GOVT. OF MEGHALAYA (FAX NO. 0364-2225978)

CHIEF SECRETARY, GOVT. OF NAGALAND (FAX NO. 0370-2270057)

CHIEF SECRETARY, GOVT. OF MIZORAM (FAX NO. 0389 2322745)

CHIEF SECRETARY, GOVT. OF MANIPUR (FAX NO. NA)

CHIEF SECRETARY, GOVT. OF TRIPURA (FAX NO. 0381-2414013/ 2351122)

CHIED SECRETARY, GOVT. OF ARUNACHAL PRADESH (FAX NO. 0360-2212466, 2215719)

Sub: Deep Depression over Bangladesh (Remnant of Cyclonic Storm "SITRANG", pronounced as "Si-Trang") weakened into a Depression over northeast Bangladesh and neighbourhood.

The Deep Depression over Bangladesh (Remnant of Cyclonic Storm "SITRANG", pronounced as "Si-Trang") moved north-northeastward with a speed of 20 kmph during past 6 hours and further weakened into a Depression and lay centered at 0530 hrs IST of 25<sup>th</sup> October over northeast Bangladesh and neighborhood near latitude 24.7°N and longitude 91.5°E, about 150 km northeast of Dhaka, 90 km north-northeast of Agartala, and 100 km south-southwest of Shillong.

It is very likely to continue to move north-northeastwards and weaken into a well marked low pressure area during next 6 hours.

# Forecast track and intensity are given below:

Date/Time(IST)	Position (Lat. <sup>0</sup> N/ long. <sup>0</sup> E)	Maximum sustained surface wind speed (Kmph)	Category of cyclonic disturbance
25.10.22/0530	24.7/91.5	40-50 gusting to 60	Depression
25.10.22/1130	26.8/92.3	25-35 gusting to 45	Well Marked Low Pressure Area

#### Warnings:

# (i) Rainfall (warning graphics enclosed)

# **Northeastern States:**

Light to moderate rainfall at most places with isolated **heavy to very heavy rainfall** is likely over Arunachal Pradesh, Assam, Meghalaya, Mizoram, & Tripura on 25<sup>th</sup> October.

## (ii) Wind warning:

Squally wind speed reaching 40-50 kmph gusting to 60 kmph is likely over north Bay of Bengal and along and off Bangladesh coast during next 6-hours and reduce thereafter.

Squally wind speed reaching 40-50 kmph gusting to 60 kmph is likely over south Assam and adjoining Meghalaya, Mizoram & Tripura during next 6 hours and reduce thereafter.

### (iii) Sea condition

**Rough to very Rough** Sea conditions are likely to prevail over North Bay of Bengal and along and off Bangladesh coast during next 6-hours.

#### (iv) Fishermen Warning (warning graphics enclosed)

Fishermen are advised not to venture into north Bay of Bengal, along and off Bangladesh coasts till noon of 25<sup>th</sup> October, 2022

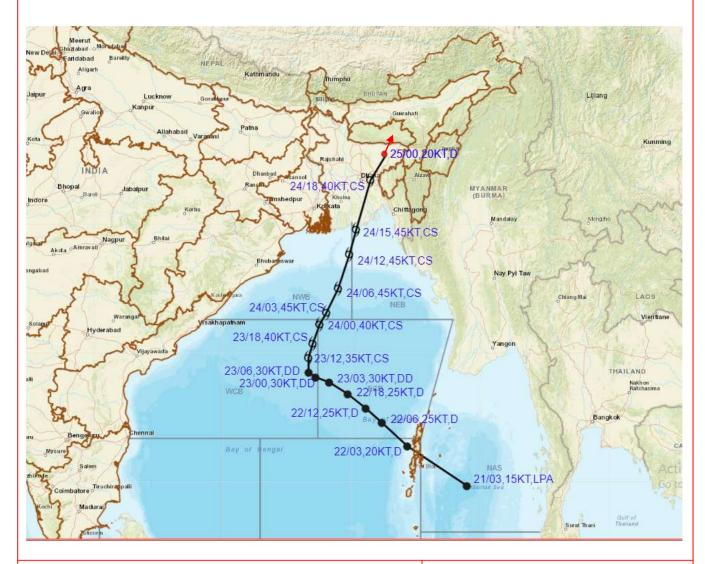
The next bulletin will be issued at 1130 hours IST of today, the 25<sup>th</sup> October, 2022.

(R. K. Jenamani) Scientist- F, Cyclone Warning Division, New Delhi

Copy to: ACWC Kolkata/ ACWC Chennai/ CWC Bhubaneswar/CWCVisakhapatnam/MO Port Blair LEGEND: Heavy Rainfall: 64.5 to 115.5mm, Very Heavy Rainfall: 115.6 to 204.4mm Most Places: more than 76% of total stations, Isolated Places: Less than 25% of total



OBSERVED AND FORECAST TRACK OF DEPRESSION OVER NORTHEAST BANGLADESH & NEIGHOURHOOD (REMANENT OF CYCLONIC STORM "SITRANG") BASED ON 0000 UTC OF 25<sup>th</sup> OCTOBER, 2022



DATE/TIME IN UTC IST=UTC + 0530

L: LOW PRESSURE AREA

WML: WELL MARKED LOW PRESSURE AREA

D: DEPRESSION (17-27 KT)

DD: DEEP DEPRESSION (28-33 KT) CS: CYCLONIC STORM (34-47 KT) SCS: SEVERE CYCLONIC STORM (48-63KT)

VSCS: VERY SEVERE CYCLONIC STORM (64-89 KT)

ESCS: EXTREMELY SEVERE CYCLONIC STORM (90-119 KT)

SuCS: SUPER CYCLONIC STORM (≥20 KT)



LESS THAN 34 KT



34.47 KT



≥ 48 KT



OBSERVED TRACK



FORECAST TRACK

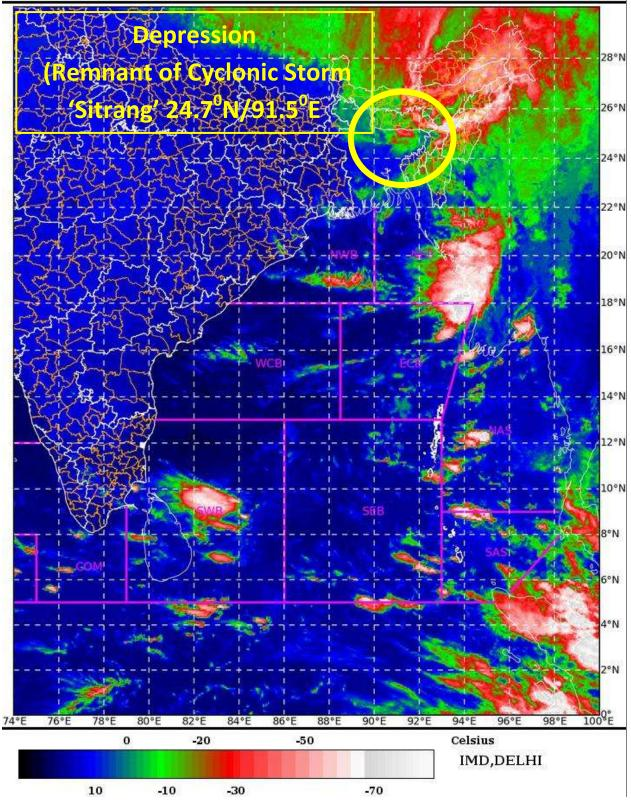


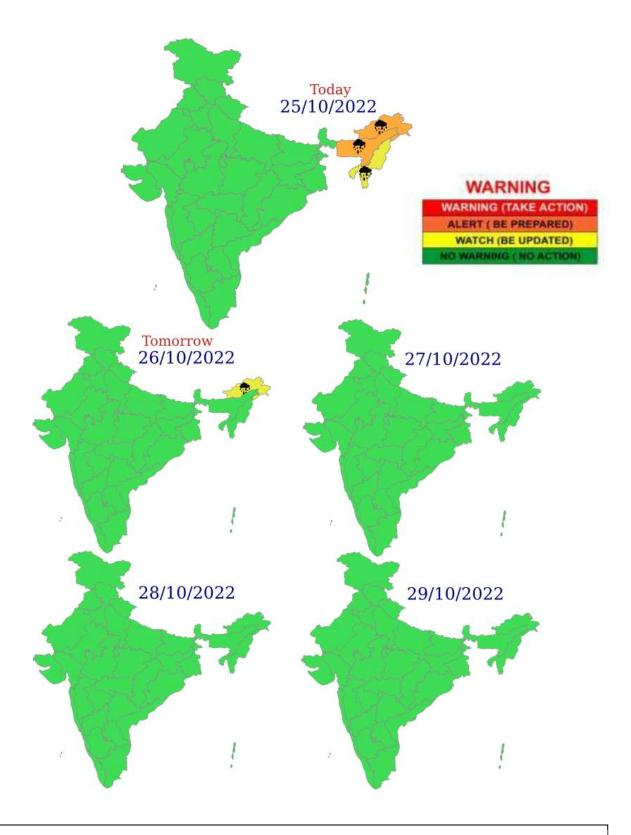
CONE OF UNCERTAINTY

SAT : INSAT-3D IMG IMG\_TIR1\_TEMP 10.8 um 25-10-2022/(0100 to 0126) GMT 25-10-2022/(0630 to 0656) IST



L1C Mercator









**Cold Wave** 





# Fishermen warning graphics

